

THIS DRAWING MAY BE USED ONLY FOR THE PURPOSE INTENDED

Legend

LBHF Administrative Area

Tree Planters

DISCLAIMER

This document has been prepared in accordance with the scope of URS' appointment with its client and is subject to the terms of that appointment. It is addressed to and for the sole and confidential use and reliance of URS' client. URS accepts no liability for any use of this document (or any model included or referred to herein) other than by its client and only for the purposes for which it was prepared and provided. No person other than the client may copy (in whole or in part) use or rely on the contents of this document, without the prior written permission of the Company Secretary of URS Infrastructure and Environment Ltd. Any advice, opinions, or recommendations within this document should be read and relied upon only in the context of the document as a whole. The contents of this document do not provide legal or tax advice or opinion.

London Borough of Hammersmith & Fulham



Surface Water Management Plan

This map is reproduced from Ordnance Survey material with the permission of Ordnance Survey on behalf of the controller of Her Majesty's Stationery Office

Majesty's Stationery Office
© Crown copyright and database right 2013 Ordnance Survey
Licence No. LA100019223

Unauthorised reproduction infringes Crown copyright and may lead to prosecution or civil proceedings.

Scale at A3	Date	Drawn by	Approved by
1:30,000	Nov 2013	DS	EC

Tree Planter Option Overview of tree planter locations

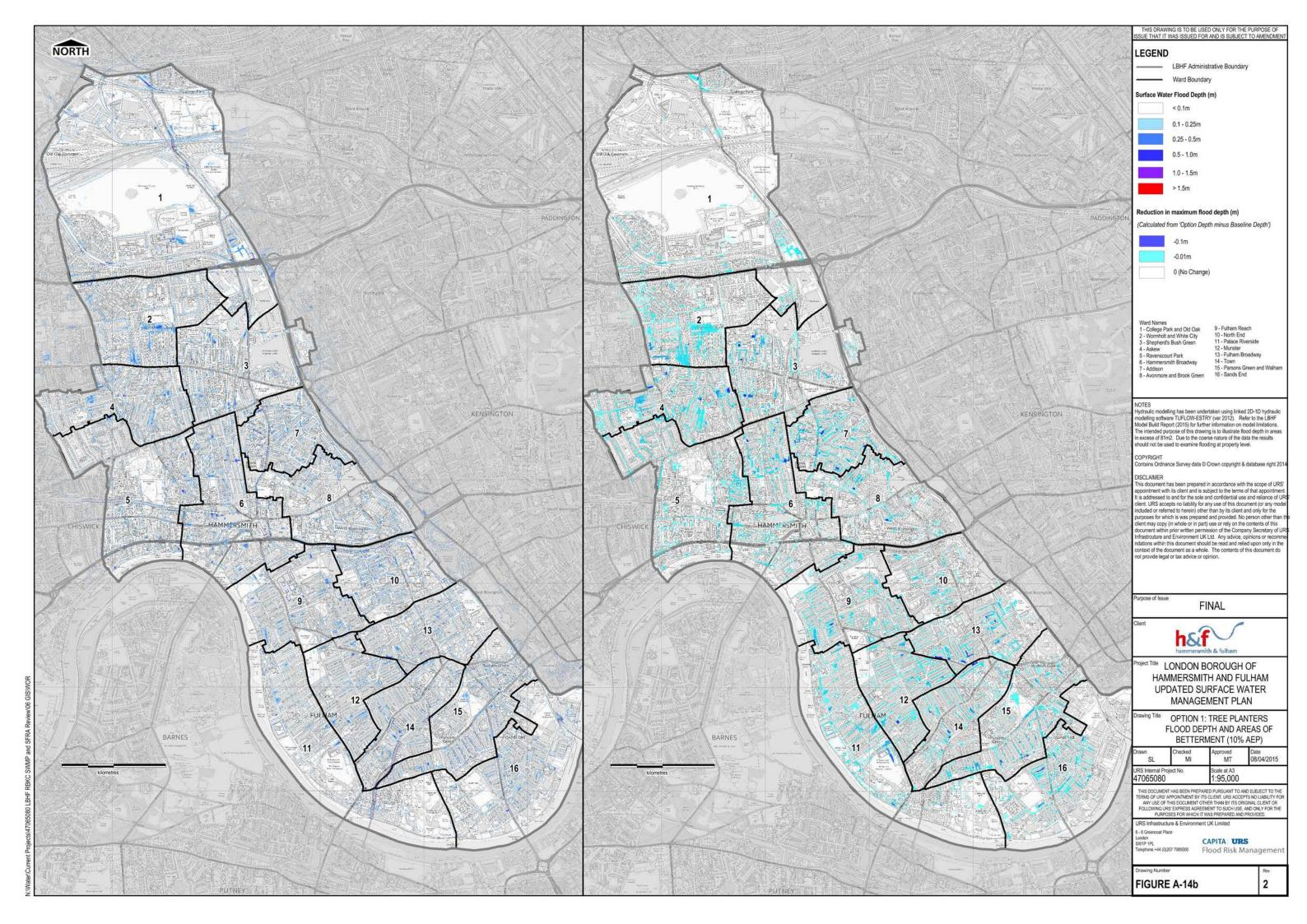
Consultants

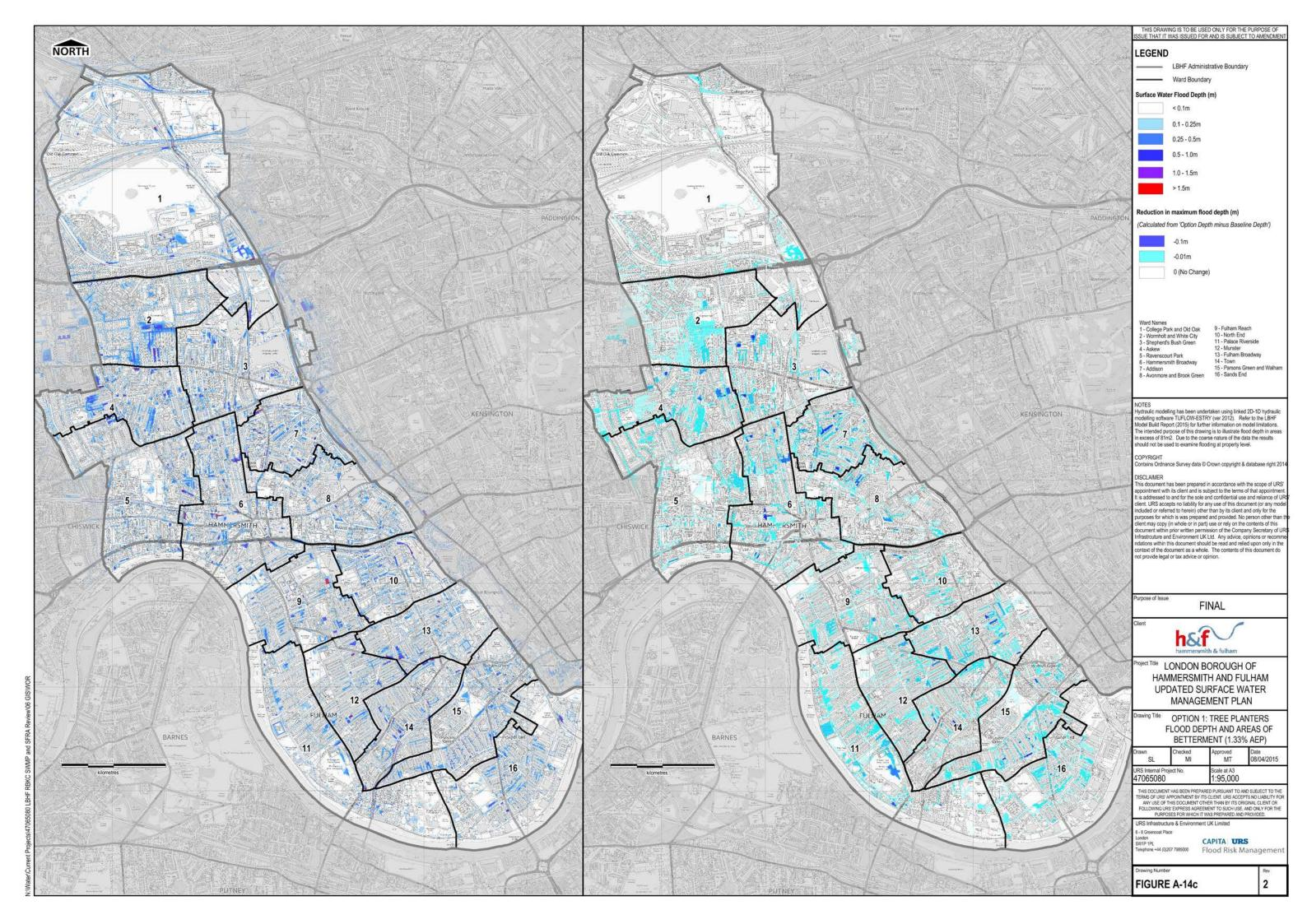
URS Infrastructure and Environment UK Ltd 6 - 8 Greencoat Place

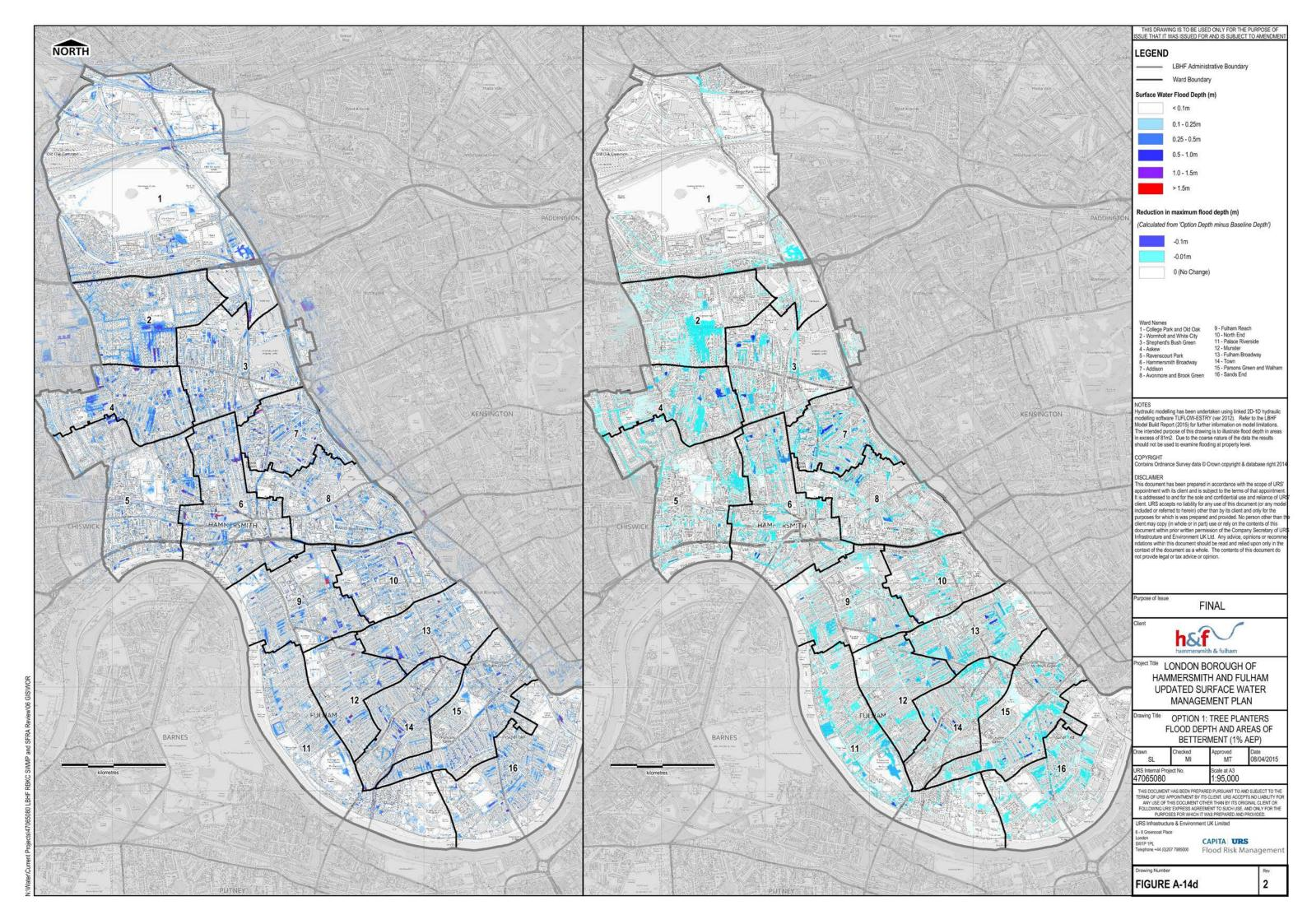
CAPITA URS SW1P

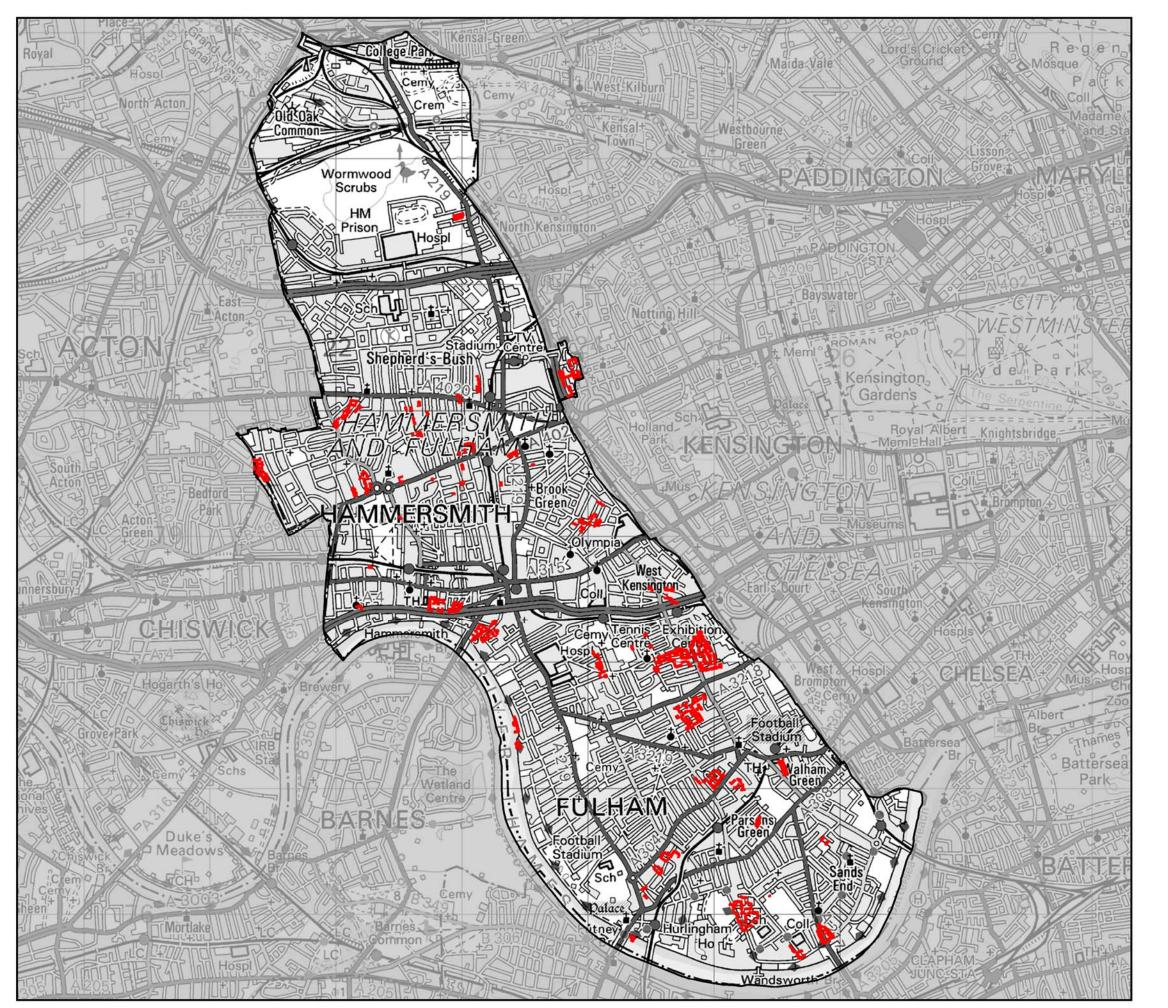
Flood Risk Management

Figure A-14a









THIS DRAWING MAY BE USED ONLY FOR THE PURPOSE INTENDED

Legend

LBHF Administrative Area

Modelled Green Roof Areas

NOTE

The green roof layer shown has been extracted from the model, and shows the roof areas of Council owned buildings which have been identified to be suitable for the installation of green roof systems

DISCLAIMER

This document has been prepared in accordance with the scope of URS' appointment with its client and is subject to the terms of that appointment. It is addressed to and for the sole and confidential use and reliance of URS' client. URS accepts no liability for any use of this document (or any model included or referred to herein) other than by its client and only for the purposes for which it was prepared and provided. No person other than the client may copy (in whole or in part) use or rely on the contents of this document, without the prior written permission of the Company Secretary of URS Infrastructure and Environment Ltd. Any advice, opinions, or recommendations within this document should be read and relied upon only in the context of the document as a whole. The contents of this document do not provide legal or tax advice or opinion.

London Borough of Hammersmith & Fulham



Surface Water Management Plan

This map is reproduced from Ordnance Survey material with the permission of Ordnance Survey on behalf of the controller of Her Majesty's Stationery Office
© Crown copyright and database right 2013 Ordnance Survey

Licence No. LA100019223

Unauthorised reproduction infringes Crown copyright and may lead to prosecution or civil proceedings.

Scale at A3 1:30,000

Nov 2013

Drawn by

Approved by

Green Roof Option Overview of Green Roof Locations

Consultants

URS Infrastructure and Environment UK Ltd 6 - 8 Greencoat Place

CAPITA URS

Flood Risk Management

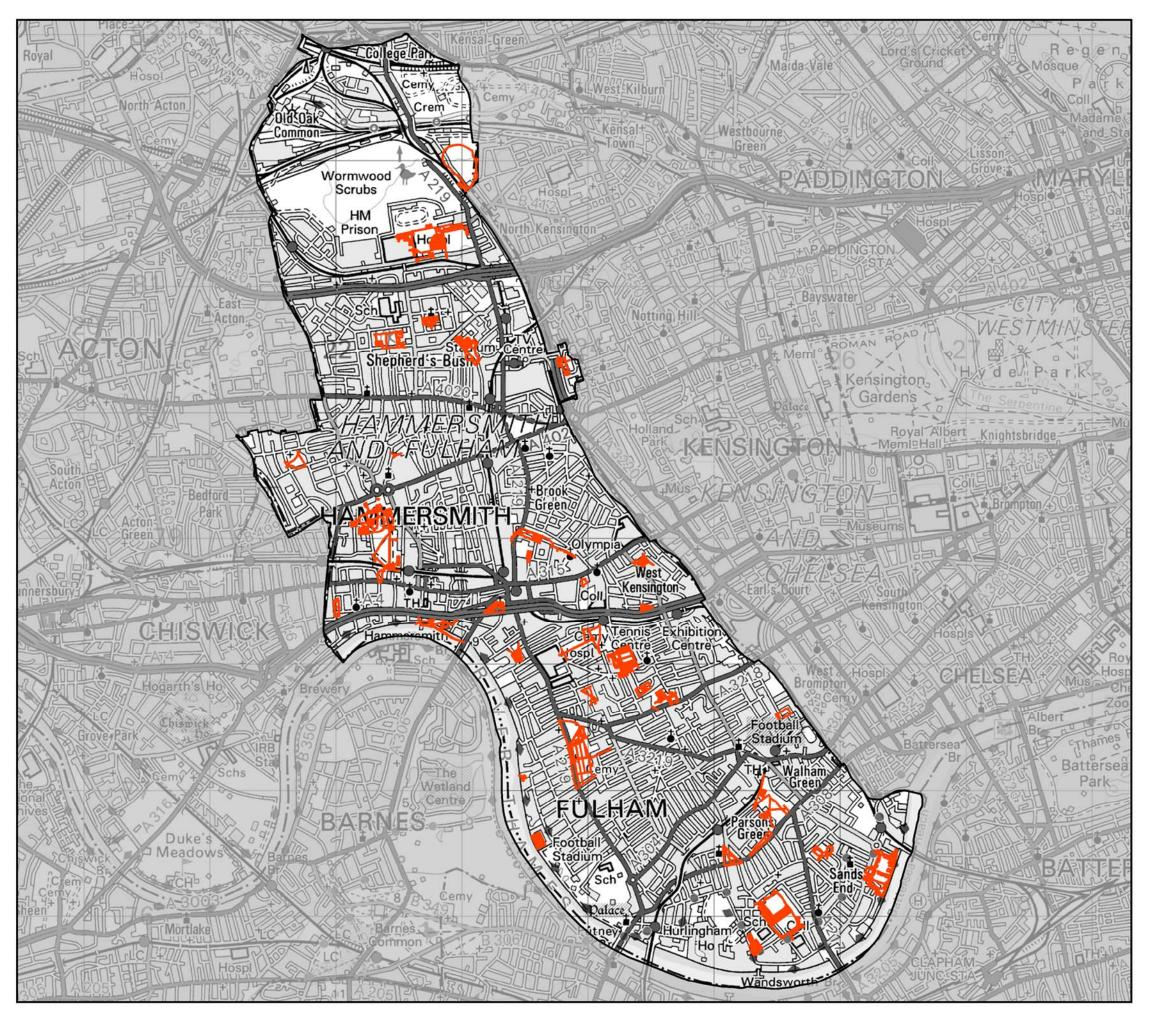
Figure A-15a

Version 1









THIS DRAWING MAY BE USED ONLY FOR THE PURPOSE INTENDED

Legend

LBHF Administrative Area

Permeable Paving Option Areas

The permeable paving layer shown has been extracted from the model, and shows areas of impermeable land (paving, footpaths etc.) that fall within council owned land.

DISCLAIMER

This document has been prepared in accordance with the scope of URS' appointment with its client and is subject to the terms of that appointment. It is addressed to and for the sole and confidential use and reliance of URS' client. URS accepts no liability for any use of this document (or any model included or referred to herein) other than by its client and only for the purposes for which it was prepared and provided. No person other than the client may copy (in whole or in part) use or rely on the contents of this document, without the prior written permission of the Company Secretary of URS Infrastructure and Environment Ltd. Any advice, opinions, or recommendations within this document should be read and relied upon only in the context of the document as a whole. The contents of this document do not provide legal or tax advice or opinion.

London Borough of Hammersmith & Fulham



Surface Water Management Plan

This map is reproduced from Ordnance Survey material with the permission of Ordnance Survey on behalf of the controller of Her Majesty's Stationery Office
© Crown copyright and database right 2013 Ordnance Survey

Licence No. LA100019223

Unauthorised reproduction infringes Crown copyright and may lead to prosecution or civil proceedings.

Scale at A3 Date Drawn by Approved by 1:30,000 Nov 2013

Permeable Paving Option Overview of Permeable Paving Locations

Consultants

URS Infrastructure and Environment UK Ltd 6 - 8 Greencoat Place

Flood Risk Management

Figure A-16a


CAPITA URS











DISCLAIMER

This document has been prepared in accordance with the scope of URS' appointment with its client and is subject to the terms of that appointment. It is addressed to and for the sole and confidential use and reliance of URS' client. URS accepts no liability for any use of this document (or any model included or referred to herein) other than by its client and only for the purposes for which it was prepared and provided. No person other than the client may copy (in whole or in part) use or rely on the contents of this document, without the prior written permission of the Company Secretary of URS Infrastructure and Environment Ltd. Any advice, opinions, or recommendations within this document should be read and relied upon only in the context of the document as a whole. The contents of this document do not provide legal or tax advice or opinion.

London Borough of Hammersmith & Fulham



Surface Water Management Plan

This map is reproduced from Ordnance Survey material with the permission of Ordnance Survey on behalf of the controller of Her Maiesty's Stationery Office

Majesty's Stationery Office
© Crown copyright and database right 2013 Ordnance Survey
Licence No. LA100019223

Unauthorised reproduction infringes Crown copyright and may lead to prosecution or civil proceedings.

Scale a	t A3	Date	Drawn by	Approved by
1:15,0	000	Nov 2013	DS	EC

Flood Storage Options Overview of Storage Locations

Consultants

CAPITA URS

URS Infrastructure and Environment UK Ltd 6 - 8 Greencoat Place

SW1P 1

Flood Risk Management

Figure A-17a



